

14 March 2019

ASX Announcement

DRILLING AT KOPAI GOLD PROJECT TO COMMENCE THIS MONTH

Eastern Goldfields explorer, **Aruma Resources Limited (ASX: AAJ) (Aruma** or **the Company)** is pleased to announce plans for its maiden drilling program at the Kopai Gold Project located 20km west of Kalgoorlie.

The Kopai Project is situated directly along strike of Evolution Mining's (ASX: EVN) major White Foil gold mine. Site preparation has been completed for the majority of drillholes, and drilling is planned to commence this month.

The first phase program at Kopai will consist of up to 13 Reverse Circulation (RC) holes drilled to a depth of 150 metres at a nominal 75 metre spacing, for a total of approximately 1,950 metres. The target depth of drilling is designed to help ensure the intersection of gold mineralisation at depth beneath cover.

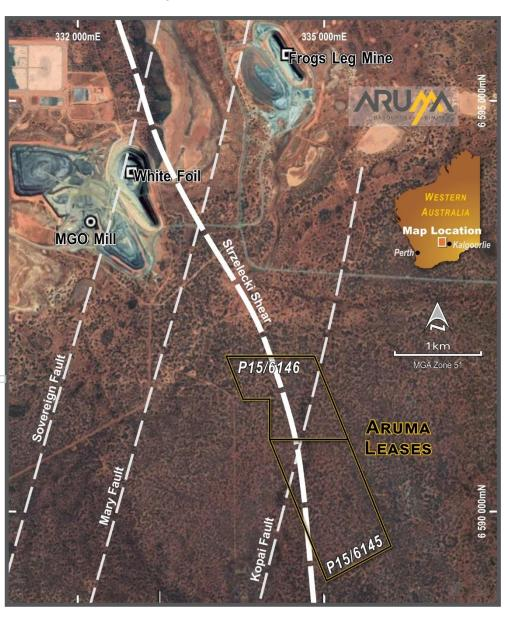


Figure 1. The location and surrounding mines at Kopai

ASX: AAJ

Capital Structure
595M Shares on Issue
12M Options on issue

Board of Directors

Non-Executive Chairman **Paul Boyatzis**

Managing Director **Peter Schwann**

Non-Executive Director

Mark Elliott

Company Secretary

Phillip MacLeod

Active Gold Projects

KOPAI PROJECT

SLATE DAM PROJECT

BEOWULF PROJECT

Head Office

Level 1, 6 Thelma Street West Perth, WA 6005

- T+61 8 9321 0177
- F+61 8 9226 3764
- E info@arumaresources.com
- www.arumaresources.com

Postal Address

PO Box 152 West Perth, WA 6872

ABN 77 141 335 364

The first phase of drilling is expected to take one week to complete and results will be reported as they become available. This maiden program is planned to be followed up with up to a similar amount of drilling at Kopai over the coming months.

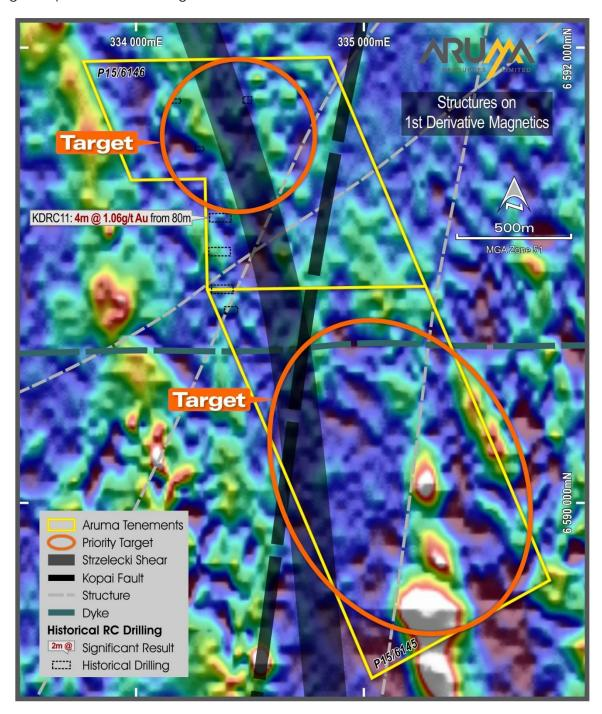


Figure 2. The Project area and significant structures on 1st derivative magnetics at Kopai with targeted drilling areas (Source: Southern Geoscience20m TMI1VD)

The structures identified by magnetics at Kopai are of two main types;

- 1. North northeast feeder structures similar to the Sovereign and Mary Faults; and
- 2. Northeast faults (Compton Shears) known to control mineralisation at Coolgardie and White Foil.

Inspection of drill chips from previous RC drilling at the Kopai project area has shown the area to have similar geology to Focus Minerals' (ASX: FML) nearby Brilliant-Tindals gold deposits, and an historic intersection on the western edge of Kopai - of 4m at 1.06g/t Au in conglomerate in drillhole KDRC 11

- reflects Aruma's targeted Black Flag Group-style mineralisation (source: Wamex Open File a110171
- MetalsX Limited Annual Mineral Exploration Report 2016, M15/1306, page 9).

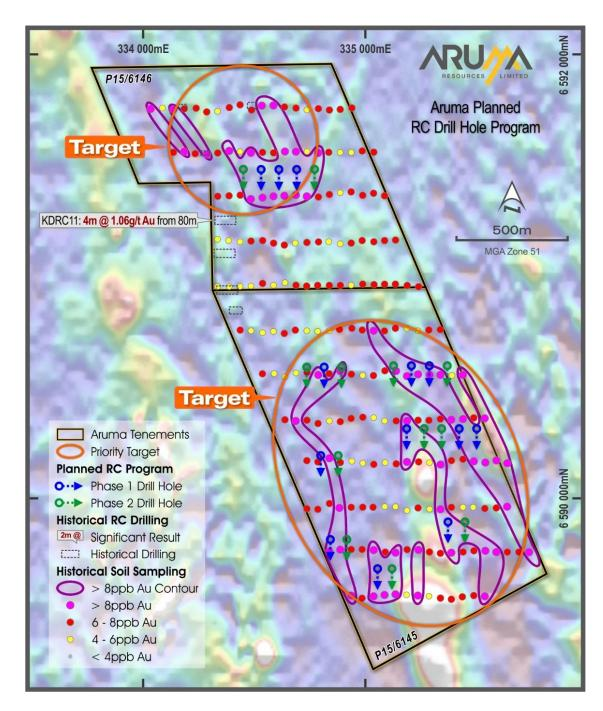


Figure 3. The location of planned drilling with gold geochemistry at Kopai on magnetics

The >8ppb gold (Au) anomaly is outlined in pink with the major co-incident Au, tellurium (Te), bismuth (Bi) and tungsten (W) anomaly in the top left of the Kopai project area (source: the geochemistry is from WAMEX a57419 open file "Delta Gold NL Annual Report on Kopai Lake Project ,1998.) Of note is the highly magnetic pod at the base of the lease area with anomalies situated to the north of the magnetic high.

For further information please contact:

Peter Schwann - Managing Director

Aruma Resources Limited Telephone: +61 8 9321 0177 Mobile: +61 417 946 370

Email: info@arumaresources.com

Media and Investor Relations

Mandate Corporate Mobile: +61 420 991 574

Email: james@mandatecorporate.com.au

Competent Person's Statement

The information in this release that relates to Exploration Results, Mineral Resources or Ore Reserves is based on information compiled by Peter Schwann who is a Fellow of the AIG and Australasian Institute of Mining and Metallurgy. Mr Schwann is Managing Director and a full time employee of the Company. Mr Schwann has sufficient experience that is relevant to the style of mineralisation and type of deposit under consideration and to the activity being undertaken to qualify as a Competent Person as defined in the 2012 Edition of the 'Australasian Code for Reporting of Exploration Results, Mineral Resources and Ore Reserve'. Mr Schwann consents to the inclusion in the release of the matters based on his information in the form and context in which it appears. All historic exploration results reported have been sourced from the Western Australian Mineral Exploration reports (WAMEX) on the DMIRS site and are available to be viewed on the WAMEX open file site of the DMIRS under the reference number supplied. The Company confirms it is not aware of any new information that materially affects the information included in the original reports.

Forward Looking Statement

Certain statements contained in this document constitute forward looking statements. Such forward-looking statements are based on a number of estimates and assumptions made by the Company and its consultants in light of experience, current conditions and expectations of future developments which the Company believes are appropriate in the current circumstances. These estimates and assumptions while considered reasonable by the Company are subject to known and unknown risks, uncertainties and other factors which may cause the actual results, achievements and performance of the Company to be materially different from the future results and achievements expressed or implied by such forward-looking statements. Forward looking statements include, but are not limited to, statements preceded by words such as "planned", "expected", "projected", "estimated", "may", "scheduled", "intends", "anticipates", "believes", "potential", "could", "nominal", "conceptual" and similar expressions. There can be no assurance that Aruma plans to develop exploration projects that will proceed with the current expectations. There can be no assurance that Aruma will be able to conform the presence of Mineral Resources or Ore Reserves, that any mineralisation will prove to be economic and will be successfully developed on any of Aruma's mineral properties. Investors are cautioned that forward looking information is no guarantee of future performance and accordingly, investors are cautioned not to place undue reliance on these forward-looking statements.

Aruma Resources Limited is a proud supporter and member of the Association of Mining and Exploration Companies, 2019.

