

#### **CORPORATE SNAPSHOT**





All readers of this presentation must refer to the Disclaimer on Page 20

### **NEWS FLOW**

21 March 2022



## High-Grade Gold Discovery at Salmon Gums Project

**ASX Announcement** 

#### **Highlights**

- Exceptional gold intersections from maiden drilling program at Salmon Gums Gold Project confirm new high-grade discovery
- Results include;
  - o 5m @ 50.2g/t Au from 42m in hole SGRC39 including
  - 3m @ 83g/t Au from 42m and
  - 1m @ 224g/t Au from 44m
  - o 4m @ 4.26g/t Au from 105m (EOH) in hole SCRC33 including
  - o 1m @ 13.35g/t Au from 108m
- Results come from 72 hole wide-spaced drill program across an interpreted 20km strike
- Drilling to date has defined high-grade mineralisation over a 4.3km strike, open at both ends and at depth
- Assays from final 12 holes are pending next phase of drilling to be planned upon interpretation of results



# SET FOR DISCOVERY IN WA

#### **Properties**

Aruma has a strong 1,361km² four project –two commodity portfolio in West Australia focussed on finding exploitable Lithium and Gold

#### How and what we are exploring for?

"Aruma has drilled 9,275m of RC at Mt Deans, Salmon Gums and Saltwater projects in 4 months since November 2021 and assays will be back by April."

#### Aruma's Peter Schwann said,

"Aruma is discovering lithium and gold on its properties and will be drilling Melrose in FYQ4."

ARUMA RESOURCES | ASX : AAJ www.arumaresources.com 4

## > ARUMA'S ACTIVE 1,361km<sup>2</sup> PROJECTS



#### **NORSEMAN LI-TO PROJECT DRILL READY:**

- Mt Deans (Ngadju Country)
  - o 1.4km<sup>2</sup> on rail-highway to port
  - Highly prospective for Li, Ta, Sn and Rb
  - 8-hole 1,156m RC awaits assays

#### YILGARN - GOLD

- Salmon Gums (Farmland)
  - 222km² Scotia host extension with gold
  - Drilling 6,390m to date 72 holes
  - Drilling defined 5m at 50g/t Au

#### **PILBARA - GOLD**

- Melrose (PKKP Country)
  - 382km² Controls Paulsens area
  - Heritage clearance scheduled April
- Saltwater (Jidi Jidi Country)
  - 756km² on Nanjilgardy fault
  - 17/60 holes anomalous Au >0.1ppm Au



#### INDICATIVE NEWS FLOW

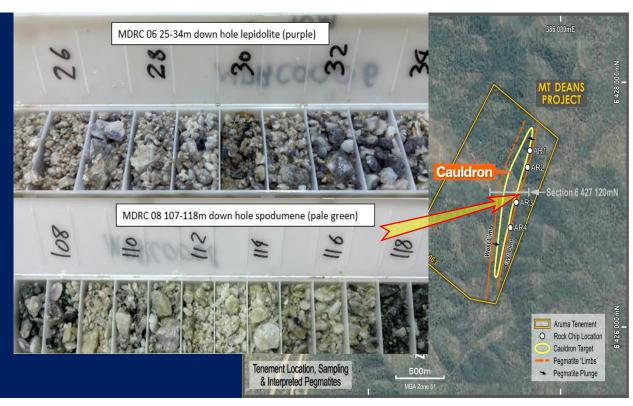


- Mt Deans Lithium-Tantalum Project, Lithium Corridor, Goldfields >1,156m RC drilling completed over full section across lease - 20m thick pegmatite
- Salmon Gums Gold Project, Norseman Belt, Goldfields 6,390m RC drilling completed-Results confirm high grade gold – 5m @ 50g/t Au
- Salmon Gums Gold Project, Norseman Belt, Goldfields 3,945m RC drilling completed in January – Results hit Norseman Style Quartz Veins – 224g/t Au
- Melrose Gold Project, Pilbara Heritage Survey in April 22
- Melrose Gold Project, Pilbara 3,000m RC drilling in Q2 22
- Melrose Gold Project, Pilbara Results of RC drilling in Q3 22

## Mt Deans Lithium Tantalum Project



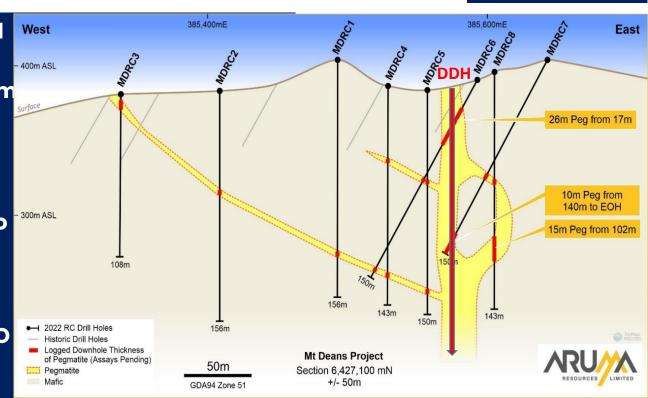
- 200km from Esperance
- In "Lithium Corridor"
- **Pegmatite** in basalts
- Strong Sample results-
- Lithium oxide (Li<sub>2</sub>O) to 2.1%; Tantalum (Ta<sub>2</sub>O<sub>5</sub>) to 556 ppm



## Mt Deans Lithium Tantalum Project



- Drill Program designed to test for Cauldron
- Discovered vertical 20m thick dyke
- 8 RC holes 1,156m completed - results in April
- PoW Approved for up to 200 holes
- Drilling 12 hole strike drilling (1.5km) in April
- Target 25mt @1.5% Li20



## Salmon Gums Gold Project

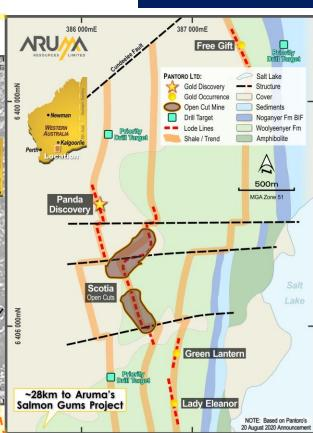


- Location –Norseman Belt
- Structure Major NE faults
- Area –222km² granted Els
- Heritage All on farmland
- Peer explorers in the district:
  - Scotia Results Multiple zones of mineralisation
  - Green Lantern Intersections -

28m at 8.41g/t Au 9m at 3.14g/t Au 9m at 5.44g/t Au \* TUL announcement [2/8/2021]

Targets HG - Scotia 2.4Mt at 5.3g/tAu for 413Koz Au





## Salmon Gums Gold Project

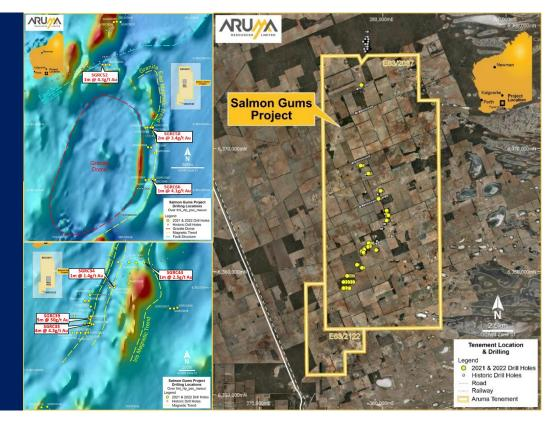


- Area –222km² granted Els
- Geology New Greenstone belt
- Similar to Scotia and Norseman
- Multiple Stratigraphic Zones
- Targets HG -Scotia ??Mt at >4g/tAu for >1m oz Au

**Contains** 

Norseman Style Quartz Veins 5m@50g/t Au

**GOLD HITS** 

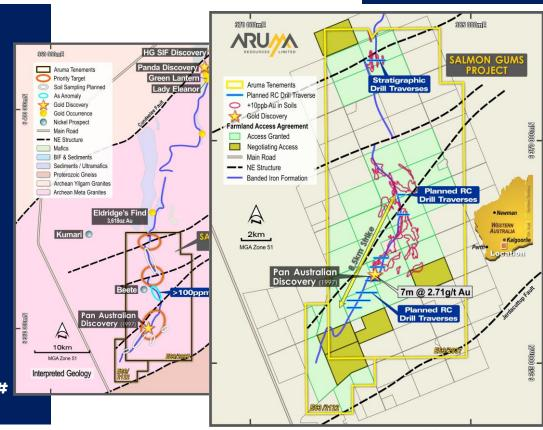


## Salmon Gums - Drilling Gold



- Pan Aust Gold Intersections \*
   7m at 2.7g/t Au
  - 3m at 1.55g/t Au 1m at 4.8g/t Au
- AAJ Phase 1 6,243m in 72 holes
- Targets –1km wide magnetics4 Stratigraphic Zones
- Gold Intersected by Aruma
  - 4m @ 4.26g/tAu from 105m Incl <u>1m@13.35g/t</u> from 108m
  - 5m @ 50.2g/t Au from 42m#
    - Incl 3m @ 83g/t Au from 42m#
    - Incl Im @ 224g/t Au from 44m#

\*(ASX announcement 6 July 2021) # ASX 21 March 22



## > Salmon Gums -Aruma Intersections ARUMA




#### **Aruma Intersections**

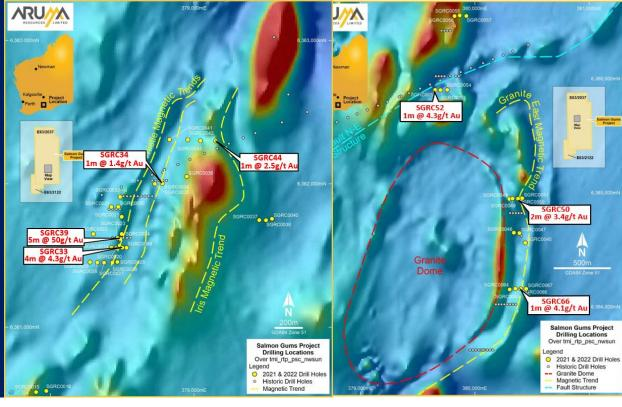
Hole SGRC33

4m at 4.26g/t Au -105m to EOH Inc 1m @13.35m from 108m

Hole SGRC39

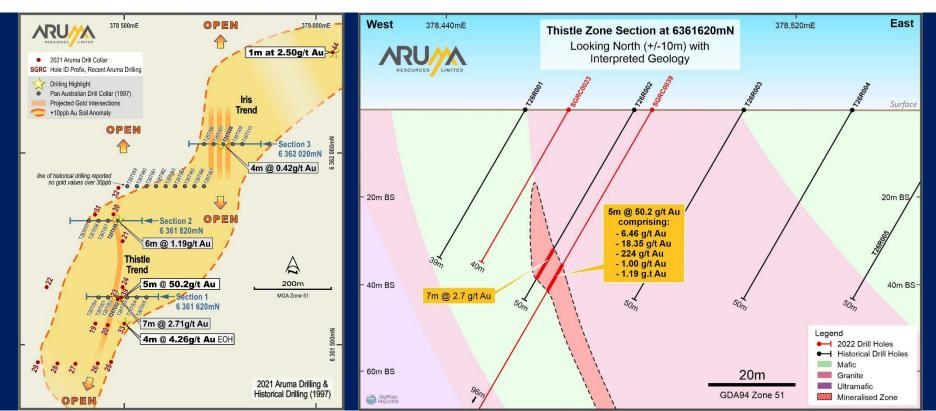
5m @ 50.2g/t Au from 42m Inc 3m @ 83g/t Au from 42m Inc 1m @ 224g/t Au from 44m





## Starter Results – 72 holes in 22km²



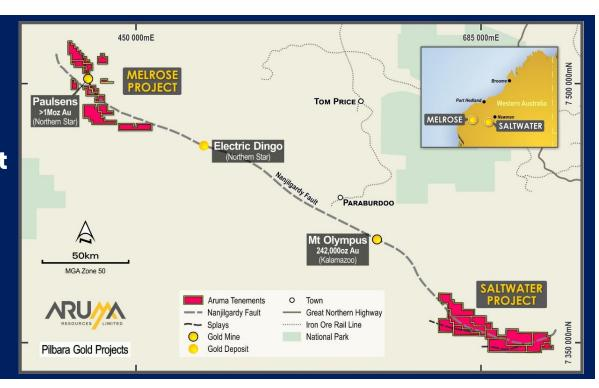


## > Pilbara Gold Projects



#### **Attractions**

- World class discoveries
- Fertile rock types
- 450km Nanjilgardy Fault
- >5M oz Corridor
- >1,000km² Lease area
- Potential Greenfields
   Camp Discovery
- Short lead times

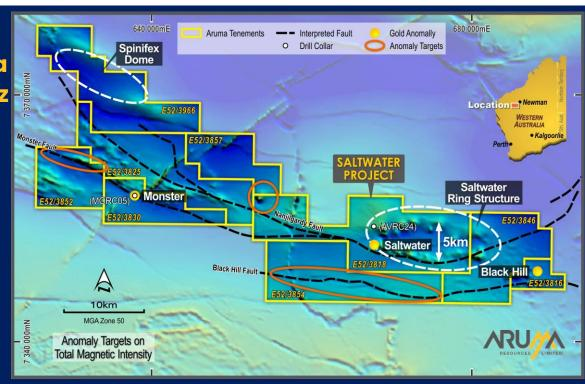


## Saltwater Project Attractions



## Why?

- Location Southern Pilbara
  - 3 deposits >1M oz
- Structure Nanjilgardy Fault
- Geophysics Two 60km²
   Mag-EM ring structures
   with splays
- Area 744km² granted -98km² on new dome
- Gold Indicators
  - Nuggets-Alteration
  - Drilling >0.3g/t Au

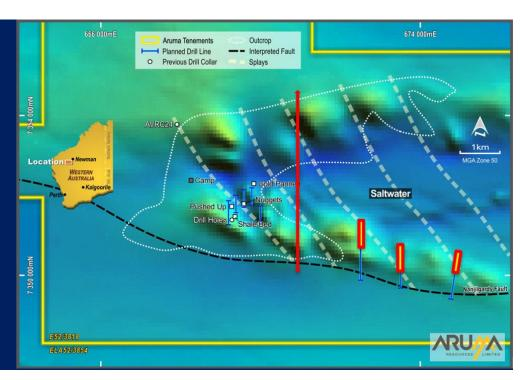


## Saltwater Gold Camp



#### New Greenfields Au area

- 17/60 holes >0.1 g/tAu
- Now over 4km long
- Drilling done 6,390m
- Open for repetitions
  - Saltwater Ring
  - Spinifex Ring
- Interpreted section
  - A-B is 5km red line

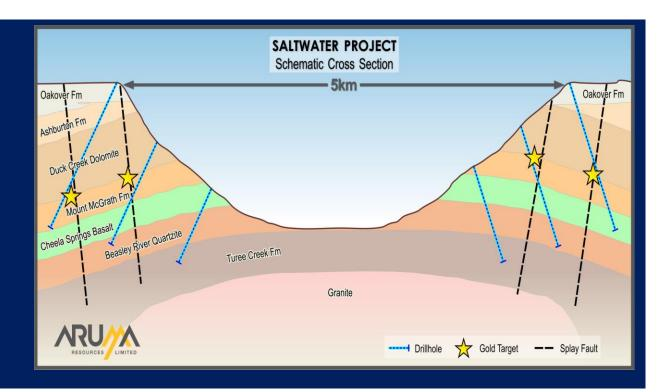


## Saltwater Gold Ring Structure



#### Structure

- Now Two 5km
   Wide Domes
- Geology
  - Same as Mt Olympus
- New Data
  - Geophysics Completed
- Gold locations



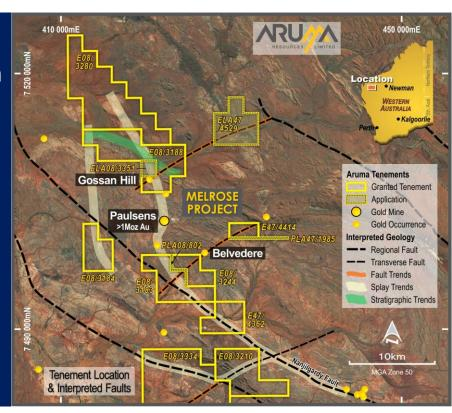
## Melrose Project Coverage



- Location Paulsens Mine >1moz
- Structure Nanjilgardy splay >13km strike length
- Area –382km² leases 282km²
   granted Heritage April 22 Drill May
- Gold Indicators
  - Rock and drilling >2g/t Au
  - Thick zones >20m >0.2g/t Au
  - Anomalies not followed up

"(It would be)Extremely unusual for no other sizeable deposit within 50km"

**Quote from Bill Beament, May 2010** 

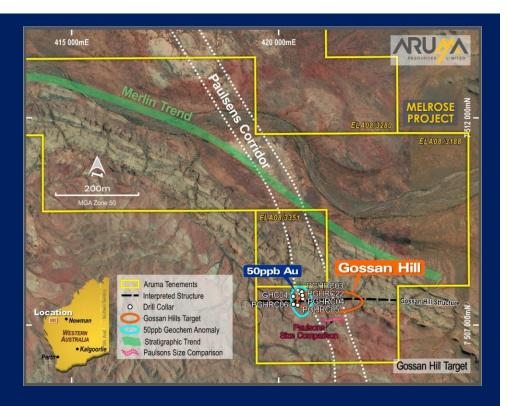


### Melrose Gold Gossan Hill



- Location 5km from Paulsens
  - · > Imoz Au produced
- Structure Paulsens Corridor
  - Gossan Hill >13km long
  - Merlin >13km long
- Orientation East West like Paulsens (shown in red to scale)
- Historic holes thick alteration

Drillhole	Depth	length of	Avg. >0.1	1m >1g/t	Depth
Number	from	zone	Au g/t	Au g/t	from
GHC0004	8	11	0.42	2.74	14
GHC0005	0	29	0.14		
GHC0006	63	18	0.26	1.44	63
PGHRC03	7	4	0.1		
PGHRC04	49	14	0.25		
PGHRC22	0	27	0.3		





# Aruma Highlights

Generating Shareholder
Returns by Drilling Gold and
Lithium-Tantalum with near
term results

- Company Metrics give strong upside
  - Market Cap ~\$15M
  - Cash ~\$5.1M
- Drilling completed for real news flow with 5,105 assays in March
- Well Funded for exploration programs
- Drilling high grade Li Ta Project completed
- Drilling strong Gold Indicators in WA GOLD
- Projects in active mining precincts
- Exploration Manager and Geologist on staff
- R&D compliant for 43% rebate >\$4.6M to date - \$458k received for 2021

ARUMA RESOURCES | ASX: AAJ www.arumaresources.com 20



## **Contact Details**

#### Peter Schwann, Managing Director

Aruma Resources Limited Telephone: +61 8 9321 0177

M: +61 417 946 370

E: info@arumaresources.com

#### **Media and Investor Relations**

James Moses Mandate Corporate

M: +61 420 991 574

E: james@mandatecorporate.com.au

#### **DISCLAIMER**



The information contained in this presentation is for informational purposes only and does not constitute an offer to issue, or arrange to issue, securities or other financial products. The information contained in this presentation in not investment of financial product advice and is not intended to be used as the basis for making investment decisions. The presentation has been prepared without considering the investment objectives, financial situation or needs of any person. Before making an investment decision, you should consider, with or without the assistance of a financial advisor, whether an investment is appropriate considering your Investment Needs, Objectives And Financial Circumstances. No representation or warranty, expressor implied, is made as to the fairness, accuracy, completeness or correctness of the information, opinions and conclusions contained in this presentation. To the maximum extent permitted by law, none of Aruma Resources Ltd, their directors, employees or agents, nor any other person accepts any liability, including, without limitation, any liability arising out of fault of negligence, for any loss arising from the use of the information contained in this presentation. No representation or warranty, express or implied is given as to the accuracy, completeness or correctness, likelihood of achievement or reasonableness or any forecasts, prospects or returns contained in this presentation nor is any obligation assumed to update such information. Such forecasts, prospects or returns are by their nature subject to significant uncertainties and contingencies. The information in this report that relates to Mineral Resources at the Trojan Gold Project is based on information prepared by MetalsX Limited as announced to the ASX on 18 August 2016 in its 2016 Annual Update of Mineral Resource and Ore Reserves.

#### **Forward Looking Statements Caution**

Certain statements contained in this document constitute forward looking statements. Such forward-looking statements are based on several estimates and assumptions made by the Company and its consultants considering experience, current conditions and expectations of future developments which the Company believes are appropriate in the current circumstances.

These estimates and assumptions while considered reasonable by the Company are subject to known and unknown risks, uncertainties and other factors which may cause the actual results, achievements and performance of the Company to be materially different from the future results and achievements expressed or implied by such forward-looking statements. Investors are cautioned that forward looking information is no guarantee of future performance and accordingly, investors are cautioned not to place undue reliance on these forward-looking statements.

#### **Competent Person Statement**

The information in this presentation that relates to Mineral Resource and Exploration Results is based on information compiled by Mr Peter Schwann who is the Managing Director of Aruma Resources Limited. Mr Schwann is a Fellow of the Australasian Institute of Geoscientists and a contributing author to the SEG. He has sufficient experience that is relevant to the style of mineralisation and type of deposit under consideration and to the activity being undertaken to qualify as Competent Person as defined in the 2012 Edition of the "Australasian Code for Reporting of Exploration Results, Mineral Resources and Ore Reserves". Mr Schwann consents to the inclusion in the release of the matters based on this information and the form and context in which it appears. All exploration results reported have previously been released to ASX and are available to be viewed on the Company website <a href="https://www.arumaresources.com">www.arumaresources.com</a> The Company confirms it is not aware of any new information that materially affects the information included in the original announcements. The Company confirms that the form and context in which the Competent Person's findings are present have not been materially modified from the original announcements. All historic data has been sourced from Western Australian Mineral Exploration reports (WAMEX) and has been validated by GIS validation procedures by Aruma staff and consultants.

For slide 17, the full Resources statement is included for the Scotia Area.

ARUMA RESOURCES | ASX : AAJ www.grumgresources.com 22